

#### tutorialspoir nt A 5 A

## www.tutorialspoint.com



https://www.facebook.com/tutorialspointindia



https://twitter.com/tutorialspoint

## Diu Fort, Diu

Diu Fort is situated in Diu Island. It was built by Portuguese in 1535 to defend themselves from the invasions of Mughals, Gujarat Sultanate, and the Rajputs. The Portuguese ruled here till 1961 and were forced away after Diu was annexed to India.

This tutorial will let you know about the history of the fort along with the structures present inside. You will also get the information about the best time to visit the fort along with nearby places and how to reach the fort.

### Audience

This tutorial is designed for the people who would like to know about the history of Diu Fort along with the interiors and design of the monument. This monument is visited by many people from India and abroad.

### **Prerequisites**

This is a brief tutorial designed only for informational purpose. There are no prerequisites as such. All that you should have is a keen interest to explore new places and experience their charm.

## **Copyright & Disclaimer**

© Copyright 2016 by Tutorials Point (I) Pvt. Ltd.

All the content and graphics published in this e-book are the property of Tutorials Point (I) Pvt. Ltd. The user of this e-book is prohibited to reuse, retain, copy, distribute, or republish any contents or a part of contents of this e-book in any manner without written consent of the publisher.

We strive to update the contents of our website and tutorials as timely and as precisely as possible, however, the contents may contain inaccuracies or errors. Tutorials Point (I) Pvt. Ltd. provides no guarantee regarding the accuracy, timeliness, or completeness of our website or its contents including this tutorial. If you discover any errors on our website or in this tutorial, please notify us at <u>contact@tutorialspoint.com</u>.



## Table of Contents

About the Tutorial Error! Bookmark not defined.	
Audience1	
Prerequisites1	
Copyright & Disclaimer1	
Table of Contents2	
1.	DIU FORT – OVERVIEW
2.	DIU FORT – HISTORY
3.	DIU FORT – ARCHITECTURE
4.	DIU FORT – HOW TO REACH?
5.	DIU FORT – NEARBY PLACES



# 1. Diu Fort – Overview

Diu Fort was built in 1535 by Portuguese to protect themselves from the invasion of Mughals, Gujarat Sultanate, and Rajputs. The rule of Portuguese was started in 1537 and ended in 1961 though India got independence in 1947. The Indian Government launched **Operation Vijay** and forced the Portuguese to leave India.



#### Diu

Diu is a Union Territory of India that is governed by Central Government of India. It was under Portuguese till 1961. Diu was a very important trade route of Arabian Sea. In 1509, there was a battle between Portugal and forces of four countries. Portuguese tried to annex Diu in 1513, 1521, 1523, 1531 but were unsuccessful. So they made a peace treaty with Bahadur Shah of Gujarat in 1535 who allowed them to build Diu Fort.

#### **Visiting Hours**

Tourists can visit the fort from morning at 8:00am to 6:00pm in the evening. It takes around two to three hours to visit the whole fort. The fort is opened on all days of the week.

#### Tickets

There is no entry fees to visit the fort.



#### Where to Stay?

There are many hotels and resorts where tourists can stay. The hotels can be divided into various categories like star hotels, budget hotels, luxury hotels etc. Diu also have resorts and bungalows where tourists can stay.

#### Best time to visit

Diu has a very pleasant climate and the people can visit the place all the year round. If the climate is considered then Diu can be visited from October to May. If festivals are concerned then Diu can be visited during the months of October and November as Navratri is celebrated during this time.



# 2. Diu Fort – History

Diu has a long history before the rule of Portuguese. The union territory was ruled by Mauryans, Kshatrapas, Guptas, Maitrakas, Chavda dynasty, Chalukyas, and Portuguese. The ruling periods of these dynasties are as follows:

- Mauryans 322 to 320BC
- Kshtrapas 1 to 415AD
- Guptas 415 to 467AD
- Maitrakas 470 to 788AD
- Chavda 789 to 941AD
- Portuguese 1537 to 1961AD

Prior to Portuguese, Diu was under Muslim rule. In 1297, **Alauddin Khilji** defeated the **Rajputs** and made Diu his territory. After that Diu was under Muslim rule for about one and a half century.


#### Diu Fort under Bahadur Shah and Portuguese

Sultan Bahadur Shah of Gujarat annexed Diu in 1530AD. He built many structures for the security of Diu which were knocked down by Portuguese to make their structures. The Portuguese tried to annex Diu to their kingdom many times but they failed. In 1531, they captured Shiyal Bet island under Nuno da Cunha and started bombing Diu but were not able to occupy it.

In 1534, the Portuguese signed a **Treaty of Bassein** and through which the occupied Bassein now known as **Vasai**. Bahadur Shah had a threat from Mughal Emperor Humayun so he made a peace treaty with Portuguese. According to this treaty, they got permission to build a fort in Diu.

Later, Bahadur Shah had no trust on Portuguese and he attacked them but was killed in the war. His body was thrown into the sea. Mahmud Shah III, nephew of Bahadur Shah, succeeded him. Diu was under Portuguese since 1961 and after that Indian govt. forced them to leave the place through Operation Vijay.





#### **Turk Attack**

Turks attacked Diu in 1538 and besieged the fort. The force included 20,000 men and 66 ships. They bombarded the fort many times. When they were about to win, they lifted up the siege. The reason for uplifting the siege is not known but from that time onwards, Turks never attacked India.



#### Location

Diu Fort is also known as **Portuguese Fort**. In Portugal it is called **Praça de Diu**. Gujarat is in the east while Arabian Sea is in the west. Kolak and Kalai rivers are on north and south respectively. Diu touches the borders of Valsad, Daman, and Junagarh.

#### Architecture of the Fort

One of the walls of this large fort touches the coastline. The fort is surrounded by sea water on three sides. The guns were put on the bastions built on the inner side of the wall. There is a double moat between outer and inner walls and is made up of sandstone rocks.

There are three gates in the fort out of which the entry gate includes five windows. Opposite to the fort, **Panikotha fort** is visible. Diu fort also consists of cannons and iron shells used during the Portuguese period. There is a bastion at the entrance gate named **St. George**. The fort has a large light house at its end. Tourists can view many monuments inside the fort. Some of them are discussed here.

#### Saint Francis of Assisi Church

Saint Francis of Assisi Church was built in 1593 in front of a plateau. The plateau is located on a hilltop and is built according to the European architecture. The church can be entered through a gate by going up through stairs. The church has now been converted into a hospital.





#### Saint Paul's Church

The construction of St. Paul's Church was done in between 1601 and 1610 on Portuguese architecture called **Baroque style**. This architecture was also adopted by many countries like Italy, Spain, America, etc. The terrace of the church is very large. The church was renovated in 1807.





#### St. Thomas Church

St. Thomas Church was constructed on the basis of Gothic architecture in 1598 by the Portuguese. The church has now been abandoned and is only functional on 1<sup>st</sup> November. In 1998, it was converted into a museum which consists of old stone inscriptions, idols, sculptures, and statues. The church has the statues of Jesus Christ and Virgin Mary. Along with it, there are statues of St. Thomas and St. Benedict which are 400 years old and made up of wood and marbles.







Diu is a union territory which is administered by the Central Government of India. It is connected to major cities by road and air transport. There is no direct train service but there are few stations nearby Diu and from there tourists can use road transport to reach Diu. Major cities with their distance by air from Diu are as follows:

- Diu to Bhavnagar 170km
- Diu to Rajkot- 179km
- Diu to Surat 202km
- Diu to Mumbai 271km
- Diu to Ahmedabad 358km
- Diu to Jamnagar 218km

#### By Air

Diu airport is connected to major cities of India and they include Mumbai, Ahmedabad, Bhuj, Lucknow, and others. People can get direct flight from these cities to Diu. Mostly Air India flights take-off and land here.

#### By Rail

There are no direct trains from Diu. The nearest meter-gauge railway station is Delwada which is around 8km from Diu. The nearest broad-gauge railway station is Veraval which is 90km away from Diu and is connected with many major cities like Ahmedabad, Mumbai, Rajkot, etc.

#### By Road

Diu has Jethibai bus stand from where tourists can catch buses for Mumbai, Ahmedabad, Veraval and other nearby places. Private bus service providers are also there that serve the purpose of connecting the tourists with other places through their bus services.

#### Local Transport

People can roam around Diu through local transport which include autos and local bus services. The tourists also have the option of renting two-wheelers like bikes, mopeds and cycles to visit Diu.



Diu is a very small place but still it has many places to visit. There are beaches, temples, and churches which the tourists can visit after roaming inside the fort. Some of these places are as follows:

#### Ghoghla Beach

Ghoghla beach is around 15km away from Diu Fort and is considered to be one of the most beautiful beaches in India. Accommodation and food facilities are also available here and tourists can stay comfortably in the hotels.



#### **Naida Caves**

Naida caves are one of the major attractions of Diu which were created by Portuguese when they dug rocks for construction. During Operation Vijay, Portuguese hid themselves in these caves. There is an opening in the caves through which sunlight comes in.






#### **Sunset Point**

There is a sunset point on Chakritirath Beach from where people can watch a nice view of sunset. The location of the beach is in the center of Diu. The beach is surrounded by palm trees.





#### **INS Khukri**


INS Khukri was a ship that sank during the war between India and Pakistan. The ship sank due to the submarine of Pakistan. When the submarine was detected, this ship was sent along with **kirpan ship** to destroy the submarine. Khukri was on its mission for testing sonar and when it found that the submarine was attacking kirpan, it went for rescue and was struck by three torpedo missiles fired by the submarine which led to sinking of the ship.





#### Zampa Gateway

Zampa Gateway is much popular in Diu and it attracts the tourists the most. Zampa Gateway was constructed during the medieval period. The gateway includes carvings of priests, angels, and lions. A chapel was also built near the gateway in 1702.





#### **Gangeshwar Temple**

The Gangeshwar temple is 3km away from Diu and Lord Shiva is worshipped here. There are five shivlingas which get wet with water during high tides. Hindu mythology says that the lingas were installed by the Panadavas. The temple is built on the sea shore so tourists can hear the noise of the waves that struck with the temple.



